# MALDIVES LAND AND SURVEY AUTHORITY

Ameenee Magu, Maafannu, Maale, 20392, Maldives. Office: +(960) 7384892 Email: survey@mlsa.gov.mv Web: www.mlsa.gov.mv



CONTROL POINT DETAILS		Station Number	PSM0638			
Coordinate Information						
Geodetic		Grid				
WGS 84		UTM Zone 43				
Lat:	5°16'53.58870"N	E:	293506.943m			
Long:	73°08'12.35329"E	N:	584095.952m			
Ellp Height:	-95.404m	Orth Height:	+0.843m			
Island Name:	B. Kamadhoo(LD0518)	Date:	30th January 2024			

Monument description & method of survey:

- Monument Type A - Concrete casted in-situ to a 300mm x 300mm x 1m long rectangular formwork.

- A 1.5m stainless steel rod driven to the ground before concrete casting with the cross marked.

- Finished same level as ground level.

- Static survey 3D control by GNSS post processing.

- Vertical datum MSL height corrected to relative to PSM0640.


General site condition & access:

- Located at the mosque at a corner.

- Easily accessible.

### Owner: B. Kamadhoo Island Council





Sketched by: Razeen

Scale: Not to scale

Date: 30th January 2024

Maldives Land and Survey Authority, Ameenee Magu, Maafannu, Maale, 20392, Maldives, Office: +(960) 7384892, Email: <u>survey@mlsa.gov.mv</u>, Web: <u>www.mlsa.gov.mv</u>

# MALDIVES LAND AND SURVEY AUTHORITY

Ameenee Magu, Maafannu, Maale, 20392, Maldives. Office: +(960) 7384892 Email: survey@mlsa.gov.mv Web: www.mlsa.gov.mv



CONTROL POINT DETAILS		Station Number	PSM0639			
Coordinate Information						
Geodetic		Grid				
WGS 84		UTM Zone 43				
Lat:	5°17'03.94108"N	E:	293569.520m			
Long:	73°08'14.35437"E	N:	584413.808m			
Ellp Height:	-95.053	Orth Height:	+1.201m			
Island Name:	B. Kamadhoo(LD0518)	Date:	30th January 2024			

#### Monument description & method of survey:

- Monument Type A - Concrete casted in-situ to a 300mm x 300mm x 1m long rectangular formwork.

- A 1.5m stainless steel rod driven to the ground before concrete casting with the cross marked.

- 100mm above ground level.

- Static survey 3D control by GNSS post processing.
- Vertical datum MSL height corrected relative to PSM0640.

- Inter-visible to PSM0640.


#### General site condition & access:

- Located at the harbour area near the northwestern quay wall pavement corner.

- Easily accessible.

### *Owner:* B. Kamadhoo Island Council





Sketched by: Razeen

Scale: Not to scale

Date: 30th January 2024

Maldives Land and Survey Authority, Ameenee Magu, Maafannu, Maale, 20392, Maldives, Office: +(960) 7384892, Email: <u>survey@mlsa.gov.mv</u>, Web: <u>www.mlsa.gov.mv</u>

# MALDIVES LAND AND SURVEY AUTHORITY

Ameenee Magu, Maafannu, Maale, 20392, Maldives. Office: +(960) 7384892 Email: survey@mlsa.gov.mv Web: www.mlsa.gov.mv



CONTROL POINT DETAILS		Station Number	PSM0640			
Coordinate Information						
Geodetic		Grid				
	WGS 84		UTM Zone 43			
Lat:	5°16'59.63730"N	E:	293754.172m			
Long:	73°08'20.36334"E	N:	584281.035m			
Ellp Height:	-95.047m	Orth Height:	+1.211m			
Island Name:	B. Kamadhoo ( LD0518 )	Date:	30th January 2024			

Monument description & method of survey:

- Monument Type A - Concrete casted in-situ to a 300mm x 300mm x 1m long rectangular formwork.

- A 1.5m stainless steel rod driven to the ground before concrete casting with the cross hair marked.

- About 150mm above ground level.

- Static survey 3D control by GNSS post processing.

- Vertical height corrected using tide prediction data of Hulhule.


#### General site condition & access:

- Located at the harbour area near the southeastern quay wall pavement corner.

- Easily accessible.

### *Owner:* B. Kamadhoo Island Council





Sketched by: Razeen Scale: Not to scale

Date: 30th January 2024

Maldives Land and Survey Authority, Ameenee Magu, Maafannu, Maale, 20392, Maldives, Office: +(960) 7384892, Email: <u>survey@mlsa.gov.mv</u>, Web: <u>www.mlsa.gov.mv</u>