MALDIVES LAND AND SURVEY AUTHORITY

Ameenee Magu, Maafannu, Maale, 20392, Maldives.

Office: +(960) 7384892 Email: survey@mlsa.gov.mv Web: www.mlsa.gov.mv



CONTROL POINT DETAILS	Station Number PSM 0635	
Coordinate Information		
Geodetic	Grid	
WGS 84	UTM Zone 43	
Lat: 5°50'05.05501"N	E: 331512.199	
Long: 73°28'41.47124"E	N: 645163.657	
Ellp Height: -96.231	Orth Height: 1.373	

Island Name: N.Maafaru (LD0560) Date: 1-Apr-24

Monument description & method of survey:

- Mushroom bolt driven to the Quay wall corner, center marked punched and PSM plate label attached with screws to the quay wall showing PSM number

- Mushroom both driven to the duay wall content, center marked punches finished to quay wall level.

 Static Survey 3D control by GNSS post processing.

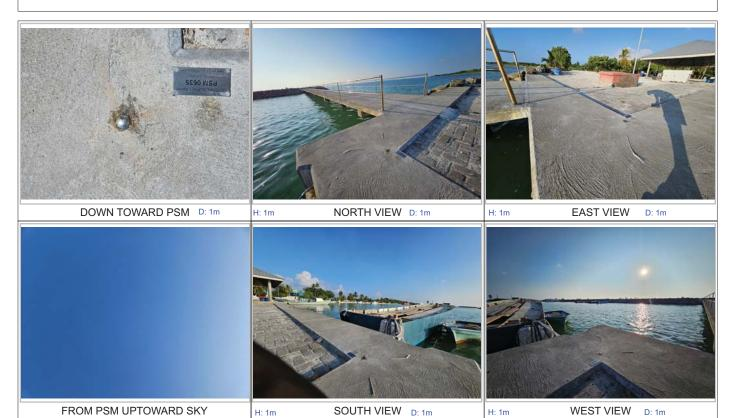
 Vertical datum MSL,height related to MSL transferred from PSM0637

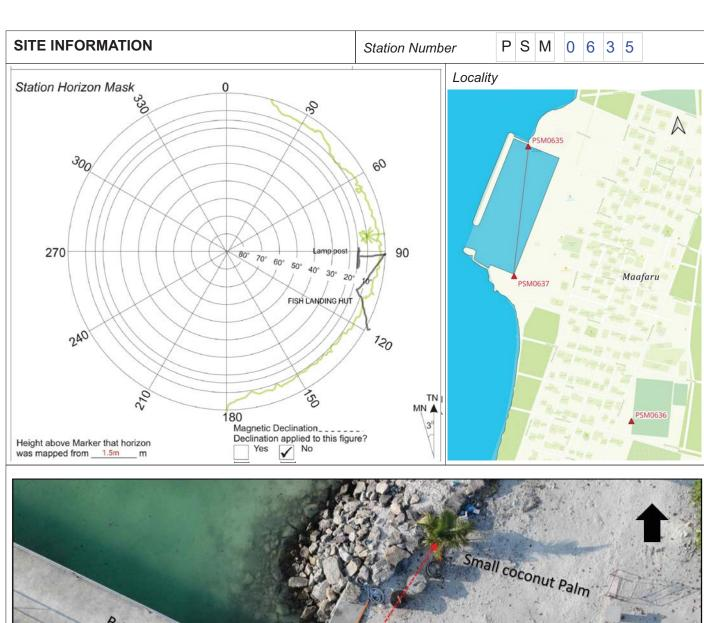
 PSM0635 is inter-visible to PSM0637

General site condition & access:

- -located at North corner of quay wall near the fish landing hut and bridge to break water.

Owner: Island Council







Sketched by: Saeed Scale: Not to scale Date: 1-Apr-24

MALDIVES LAND AND SURVEY AUTHORITY

Ameenee Magu, Maafannu, Maale, 20392, Maldives.

Office: +(960) 7384892 Email: survey@mlsa.gov.mv Web: www.mlsa.gov.mv



CONTROL POINT DETAILS	Station Number PSM 0636	
Coordinate Information		
Geodetic	Grid	
WGS 84	UTM Zone 43	
Lat: 5°49'47.10267"N	E: 331686.605	
Long: 73°28'47.18923"E	N: 644611.747	
Ellp Height: -96.528	Orth Height: 1.090	

Island Name: N.Maafaru (LD0560) Date: 1-Apr-24

Monument description & method of survey:

- Concrete casted in situ to diameter 0.254m pvc pipe,1m in length, 1.5m s/s rod driven to ground as the centre with cross a mark. Monument labelled with s/s plate stating the point No

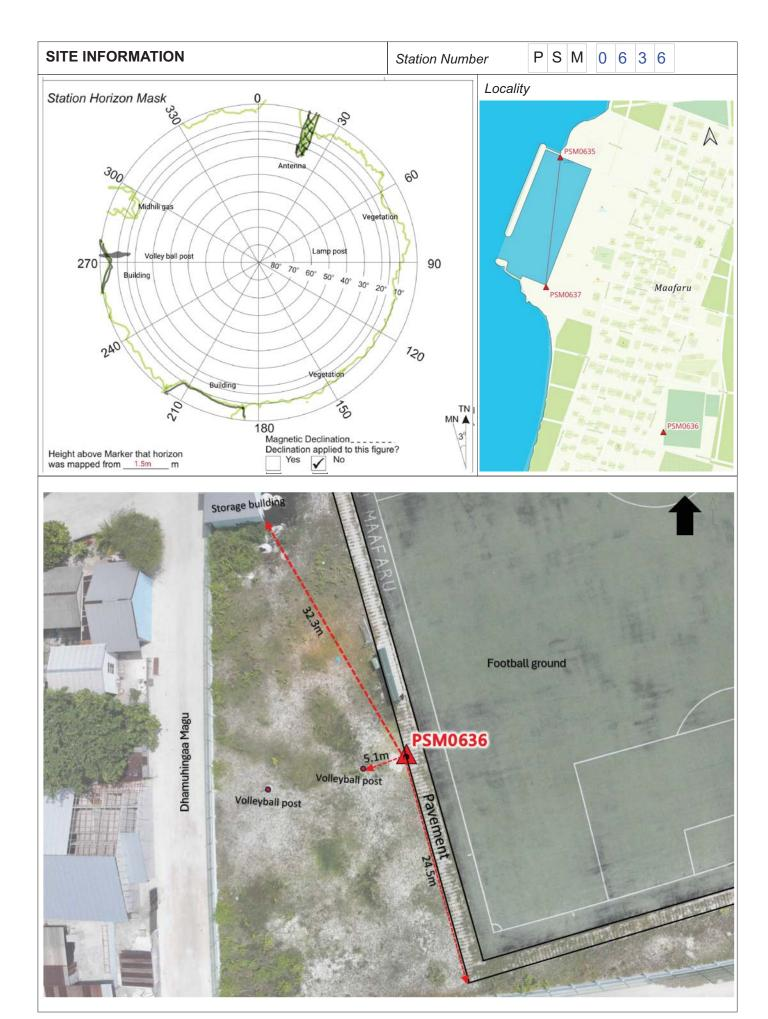
- Finished to the Ground level
 Static Survey 3D control by GNSS post processing.
 Vertical datum MSL,height related to MSL transferred from PSM0637

General site condition & access:

-Located at the edge of curb on west side of turf ground. -easily accessible.

Owner: Council





Sketched by: Saeed Scale: Not to scale Date: 1-Apr-24

MALDIVES LAND AND SURVEY AUTHORITY

Ameenee Magu, Maafannu, Maale, 20392, Maldives.

Office: +(960) 7384892 Email: survey@mlsa.gov.mv Web: www.mlsa.gov.mv



CONTROL POINT DETAILS	Station Number PSM 0637	
Coordinate Information		
Geodetic	Grid	
WGS 84	UTM Zone 43	
Lat: 5°49'56.78445"N	E: 331470.932	
Long: 73°28'40.15200"E	N: 644909.723	
Ellp Height: -96.202	Orth Height: 1.396	

Island Name: N.Maafaru (LD0560) Date: 1-Apr-24


Monument description & method of survey:

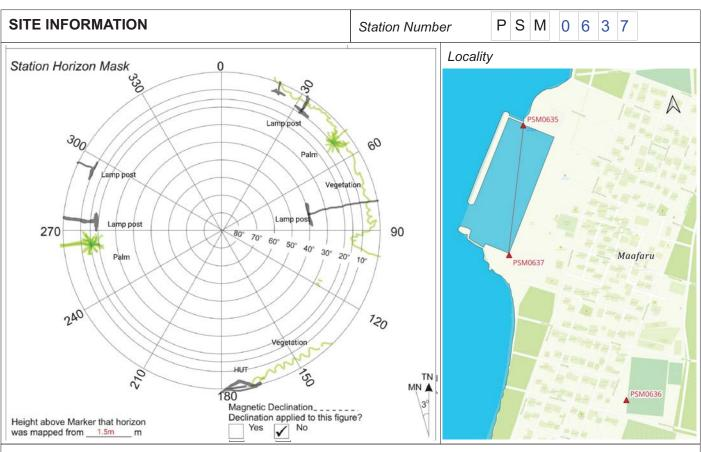
- Mushroom bolt-driven to the Quay wall corner, center marked punched and PSM plate label attached with screws to the quay wall showing PSM number
- finished to quay wall level GNSS Static Survey post Processing.Method of Observation
- Vertical height corrected using tide prediction data Vertical Height Correction Method PSM0635 is inter-visible to PSM0637


General site condition & access:

- -located at South corner of quay wall. easily accessible.

Owner: Council







Sketched by: saeed Scale: Not to scale Date: 1-Apr-24